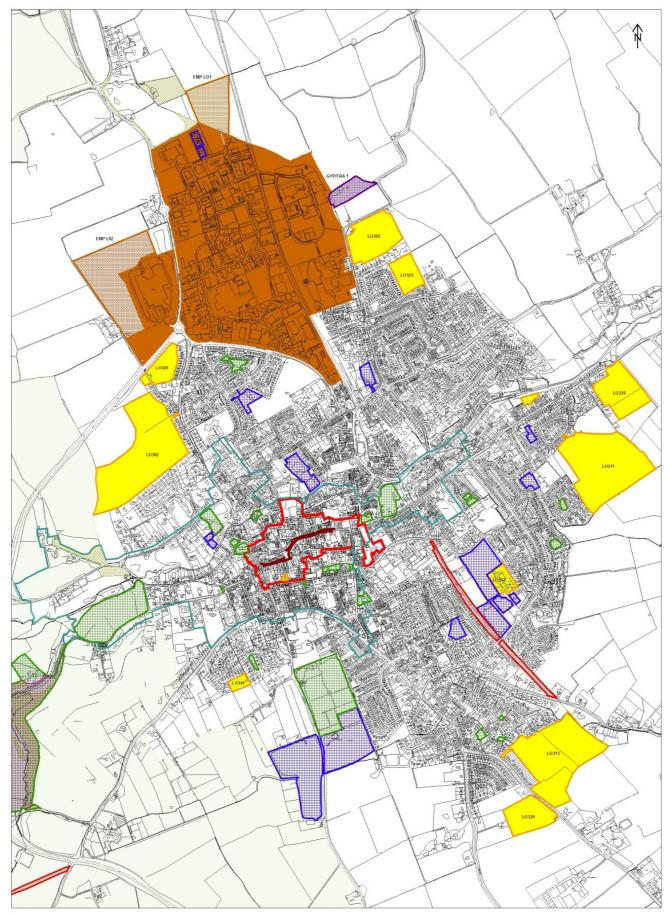


# SP13 - Revised Legbourne Settlement Proposals Map

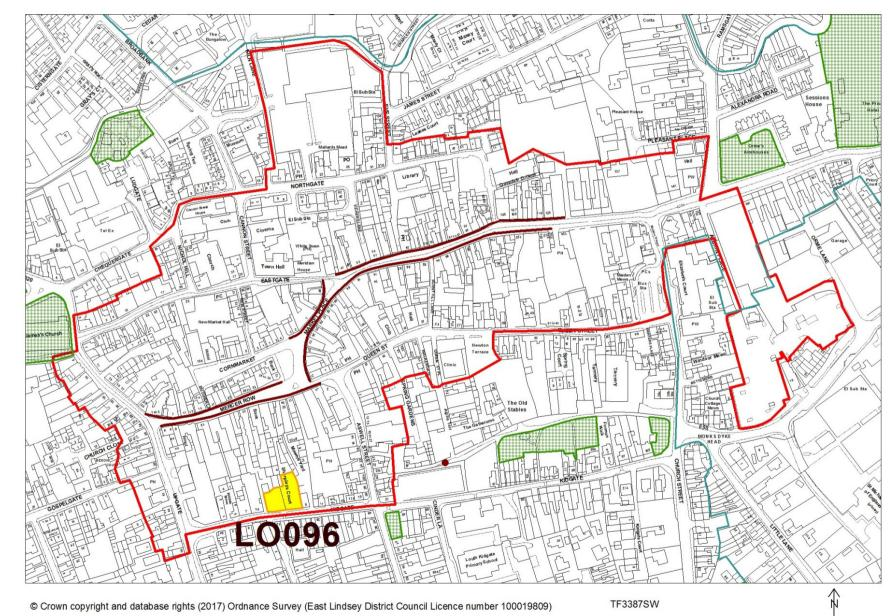
1:4000





© Crown Copyright and database rights (2017) Ordnance Survey (Licence Number 100019809)

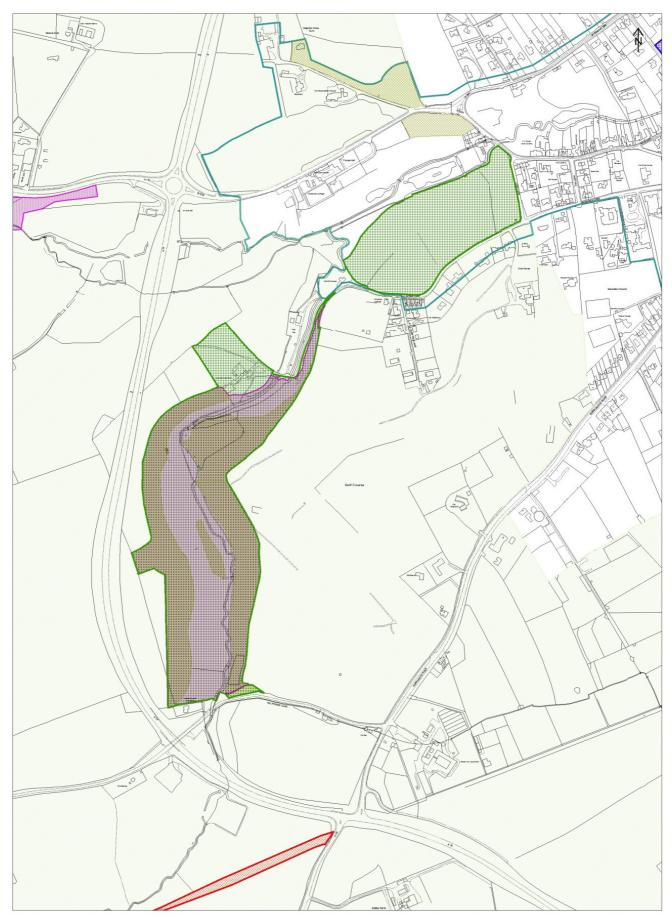
Scale 1:12000



#### SP15 - Revised Louth Town Centre Settlement Proposals Map

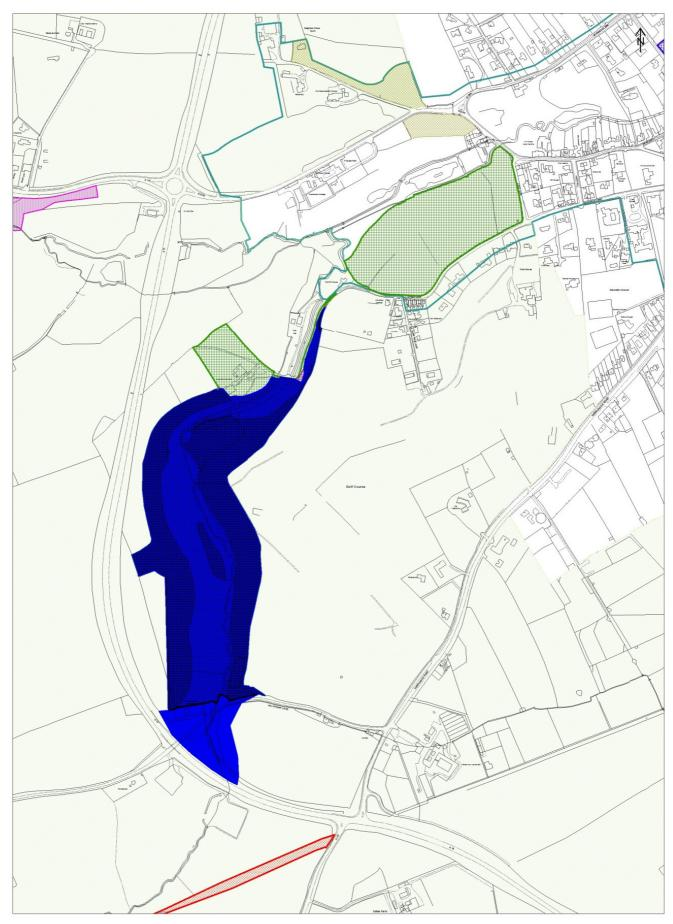
1:2000

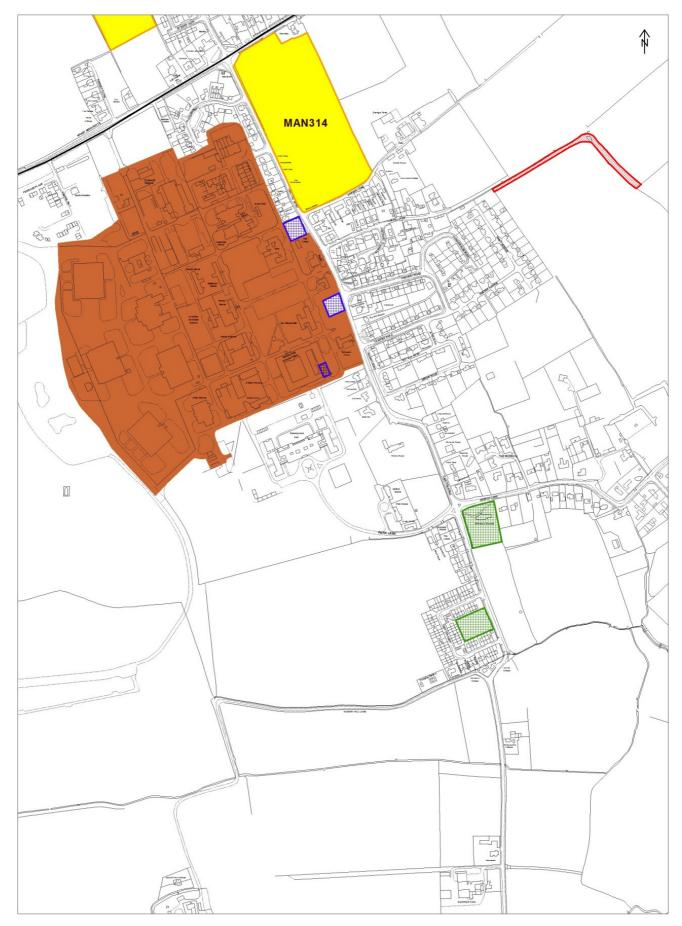
# SP16 - Revised Louth Hubbards Hills Map One



 $\ensuremath{\mathbb{C}}$  Crown Copyright and database rights (2017) Ordnance Survey (Licence Number 100019809)

# SP17 - Revised Louth Hubbards Hills Map Two



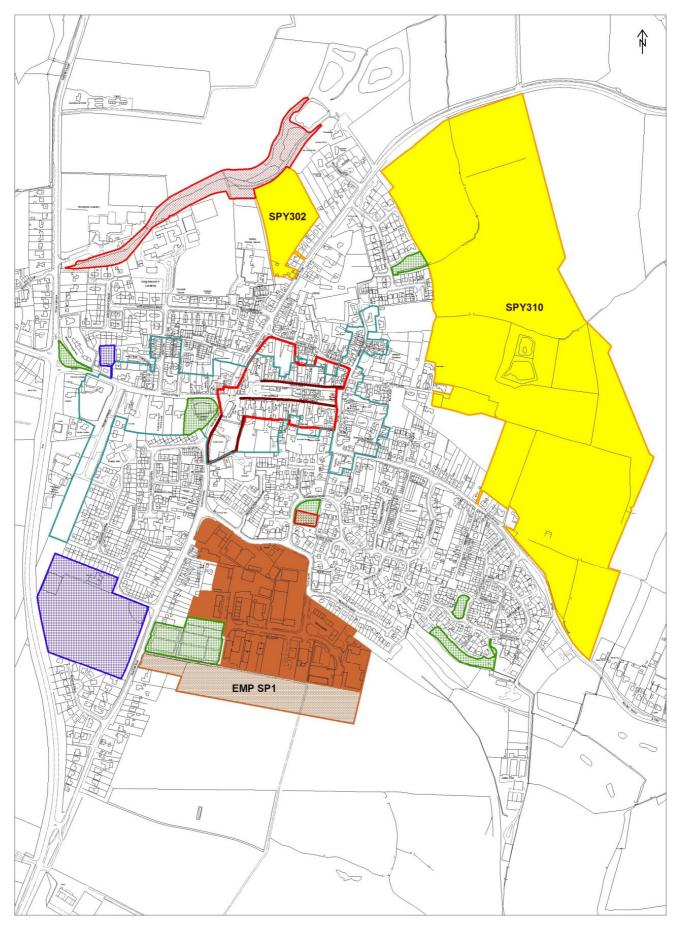


# SP18 - Revised Manby Settlement Proposals

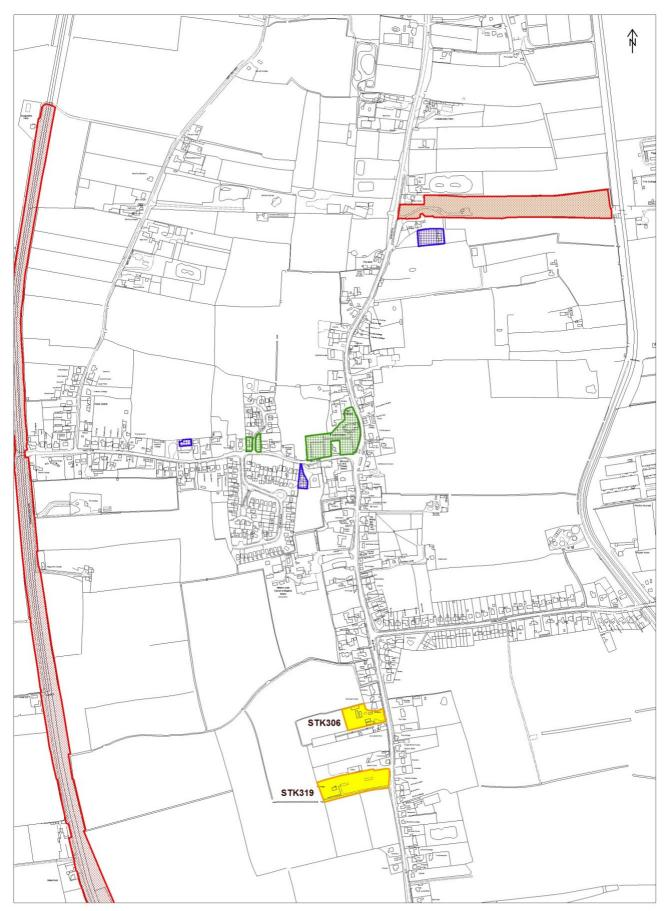
© Crown Copyright and database rights (2017) Ordnance Survey (Licence Number 100019809)



SP19 - Revised Marschapel Settlement Proposals Map

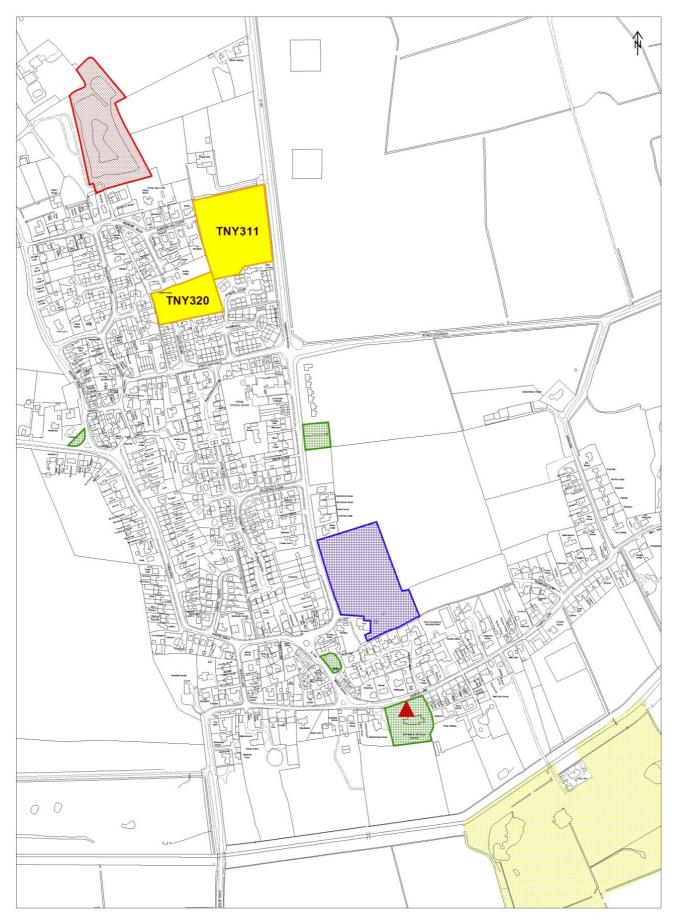


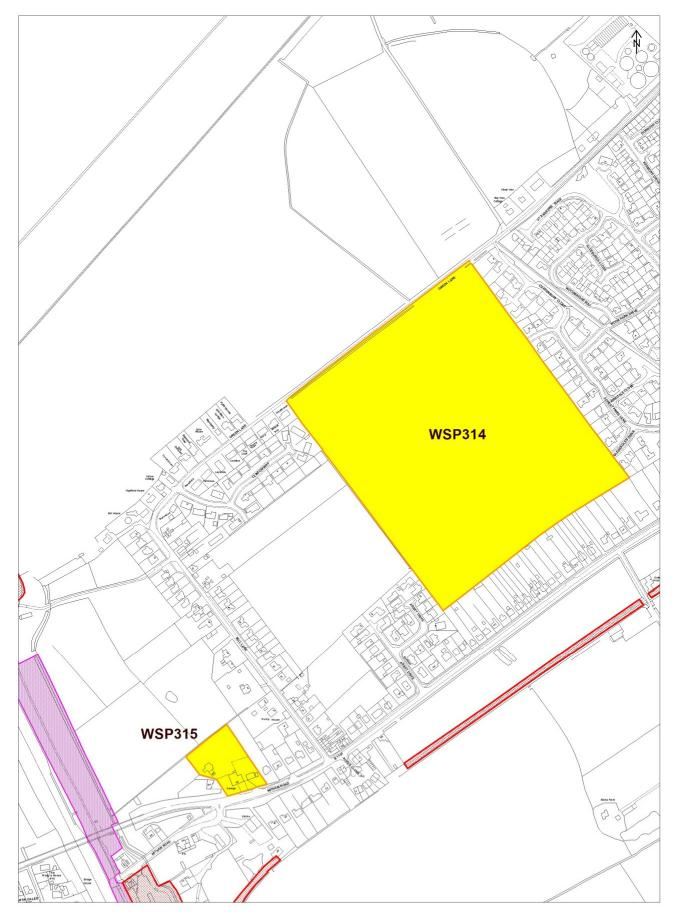
# SP20 - Revised Spilsby Settlement Proposals Map



#### SP21 - Revised Stickney Settlement Proposals Map

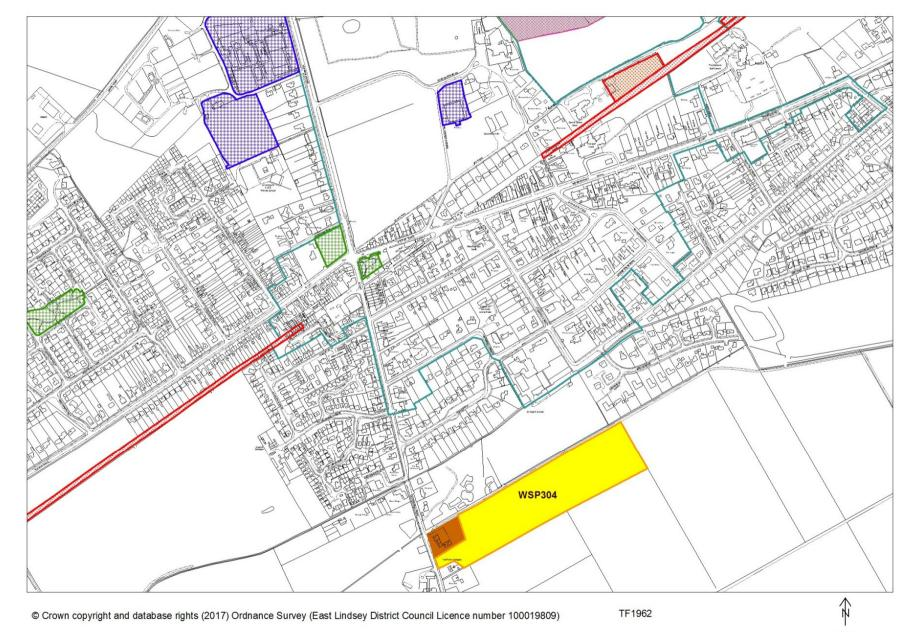
# SP22 - Revised Tetney Settlement Proposals Map





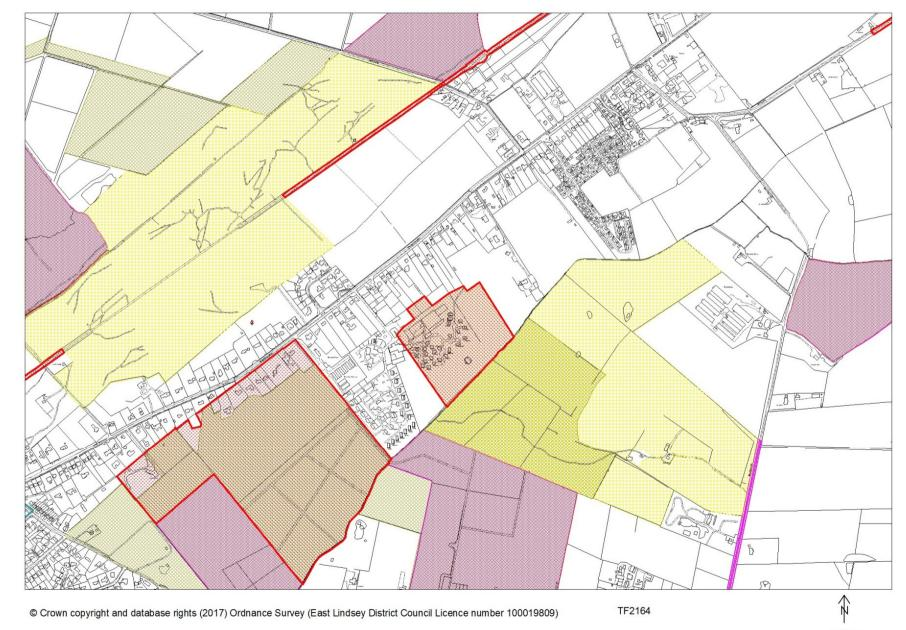
### SP23 - Revised Woodhall Spa Settlement Proposals Map

© Crown Copyright and database rights (2017) Ordnance Survey (Licence Number 100019809)



#### SP24 - Revised Woodhall Spa Settlement Proposals Map

1:5000



### SP25 - Revised Woodhall Spa Settlement Proposals Map