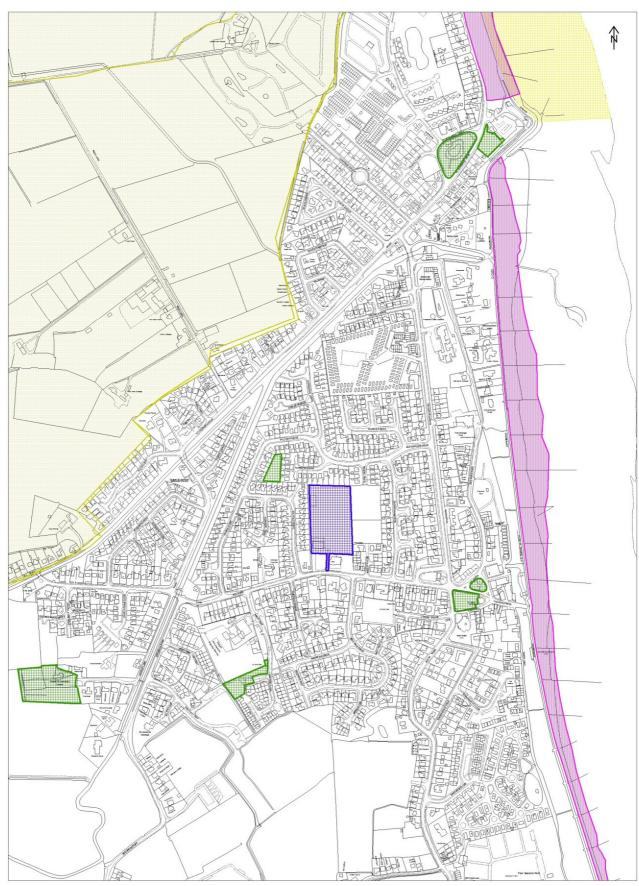


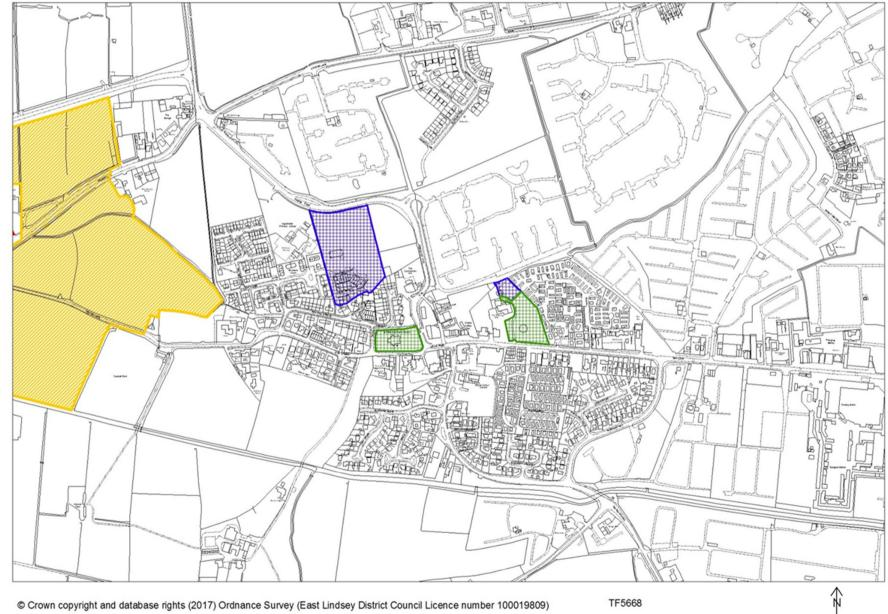
SP26 - Revised Wragby Settlement Proposals Map

© Crown copyright and database rights (2017) Ordnance Survey (East Lindsey District Council Licence number 100019809)



SP27 - Revised Chapel St Leonards Settlement Proposals Map

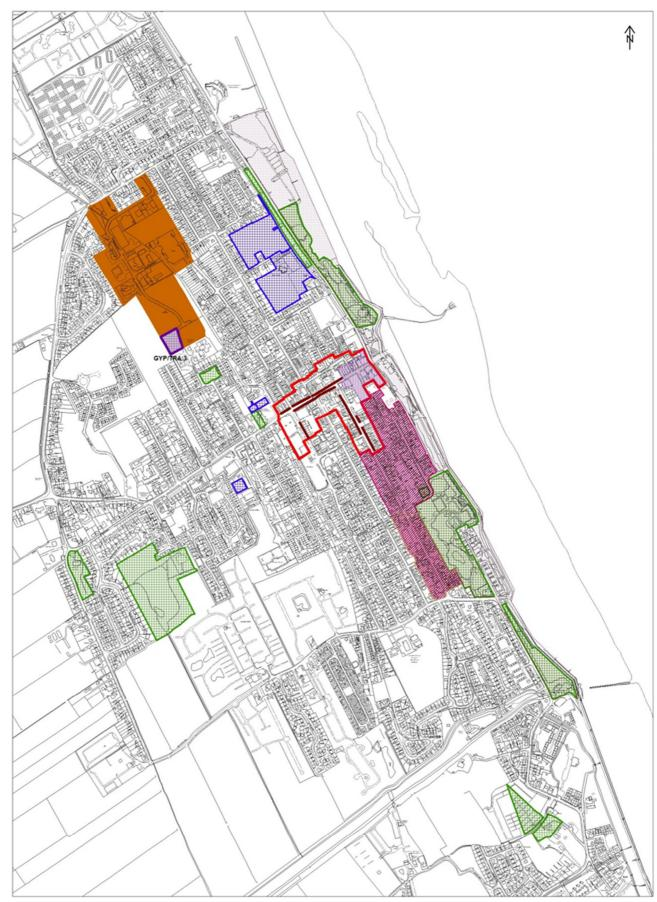
© Crown Copyright and database rights (2017) Ordnance Survey (Licence Number 100019809)



SP28 - Revised Ingoldmells Settlement Proposals Map

© Crown copyright and database rights (2017) Ordnance Survey (East Lindsey District Council Licence number 100019809)

1:5000

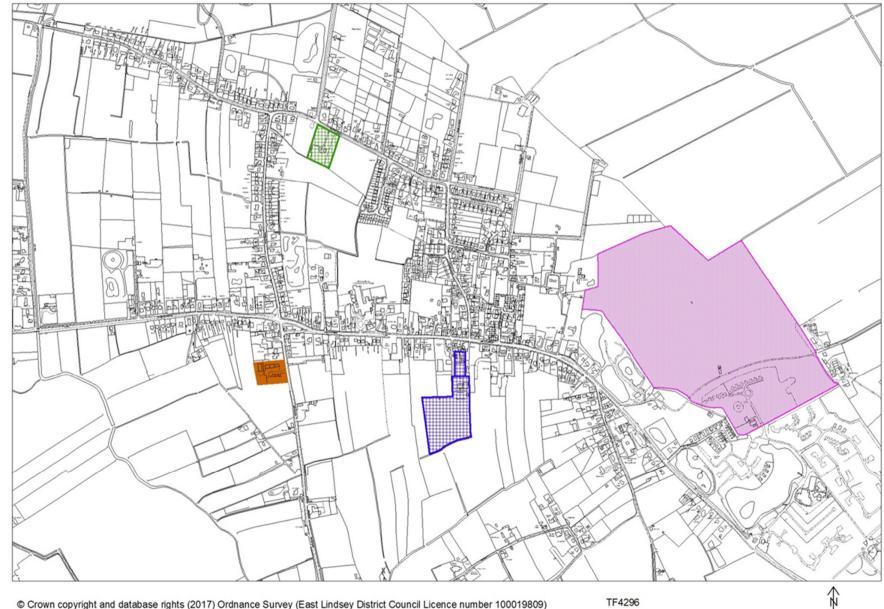


SP29 - Revised Mablethorpe/Trusthorpe Settlement Proposals Map



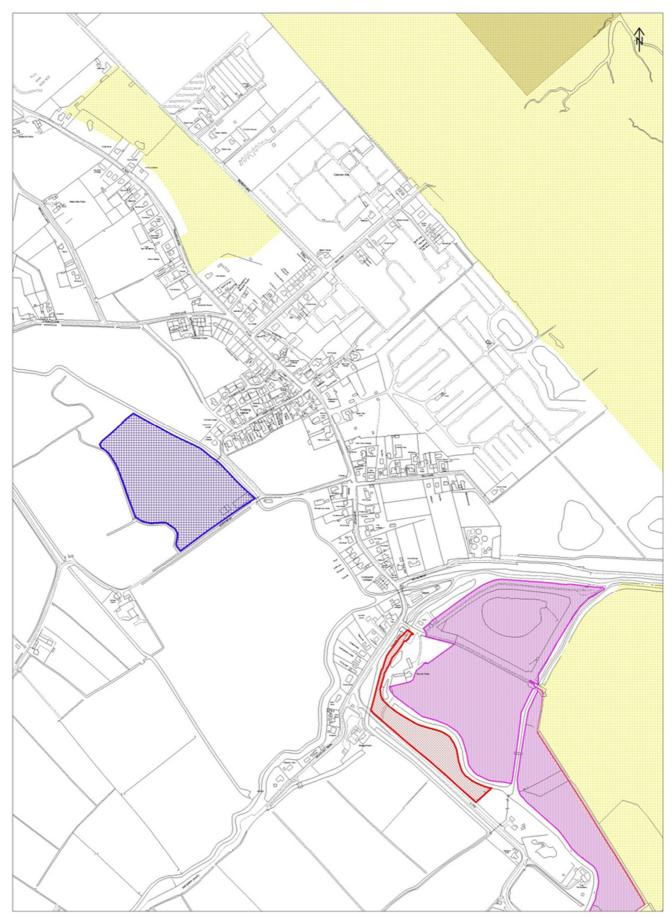
SP30 - Revised Sutton on Sea Settlement Proposals Map

© Crown Copyright and database rights (2017) Ordnance Survey (Licence Number 100019809)

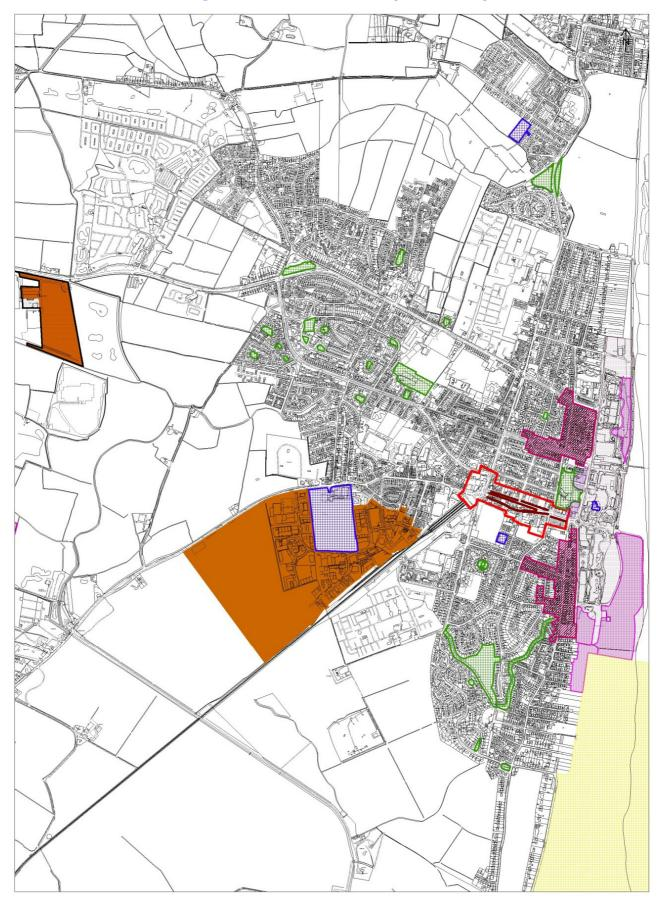


SP31 - Revised North Somercotes Settlement Proposals Map

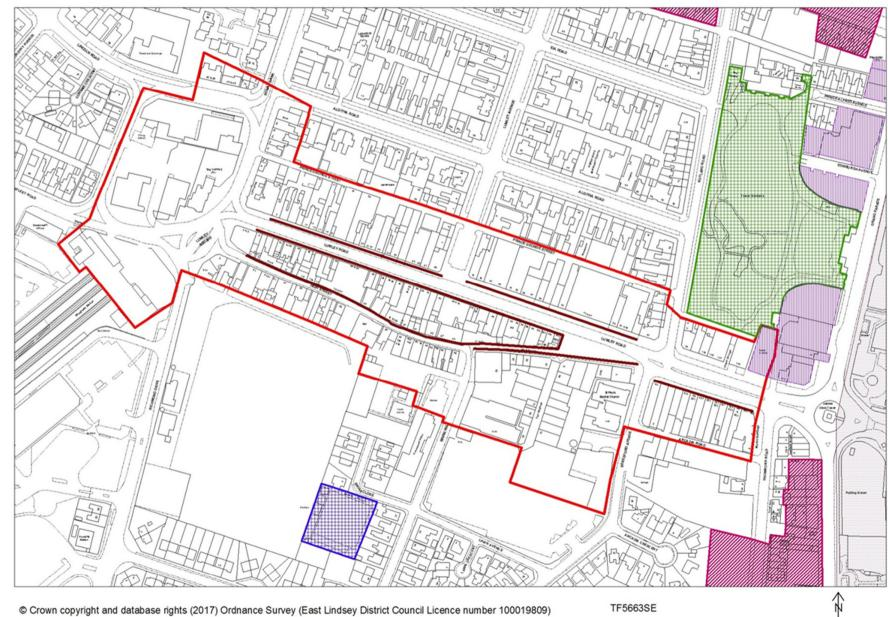
© Crown copyright and database rights (2017) Ordnance Survey (East Lindsey District Council Licence number 100019809)



SP32 - Revised Saltfleet Settlement Proposals Map

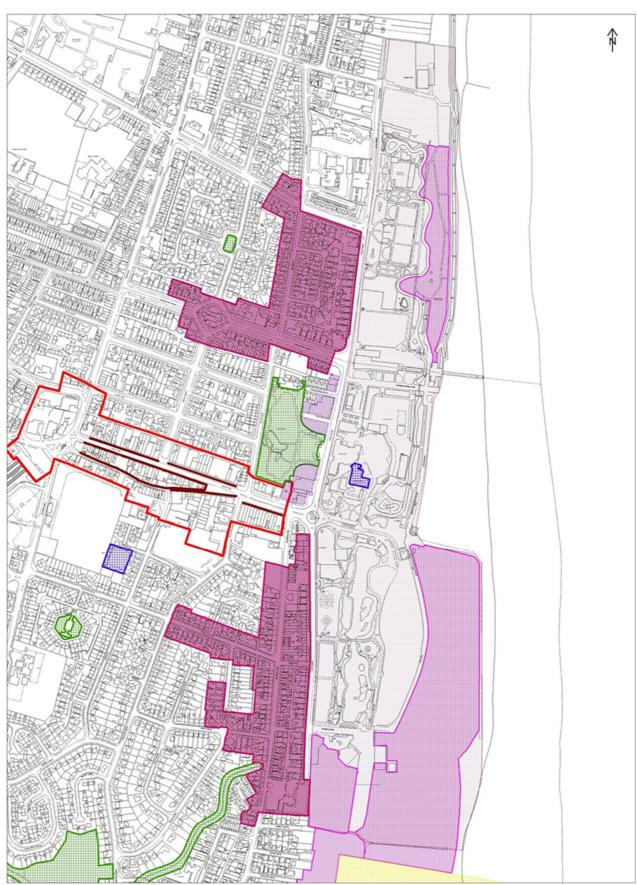


SP33 - Revised Skegness Settlement Proposals Map



SP34 - Revised Skegness Town Centre Settlement Proposals Map

© Crown copyright and database rights (2017) Ordnance Survey (East Lindsey District Council Licence number 100019809)



SP35 - Revised Skegness Foreshore Settlement Proposals Map

© Crown Copyright and database rights (2017) Ordnance Survey (Licence Number 100019809)